SMOKY LAKE COUNTY

Minutes of the **County Council Meeting** held on Thursday, **April 11**, **2024**, at 9:01 A.M. held both virtually online and physically in Council Chambers.

The meeting was called to order by the Reeve, Jered Serben, in the presence of the following persons:

		ATTENDANCE
Div. No.	Councillor(s)	Thursday, Apr. 11, 2024
1	Dan Gawalko	Present in Chambers
2	Linda Fenerty	Present in Chambers
3	Dominique Cere	Present in Chambers
4	Lorne Halisky	Present in Chambers
5	Jered Serben	Present in Chambers
Interim CAO	Lydia Cielin	Present in Chambers
Finance Manager	Brenda Adamson	Present in Chambers
Executive Svcs/R.S.	Patti Priest	Present in Chambers
*****	******	*****
Observers in Attenda	ance Upon Call to Order:	
Plan. & Dev. Manager	Jordan Ruegg	Virtually Present
Enviro. & Parks Manager	Dave Franchuk	Virtually Present
Ag. Fieldman	Carleigh Danyluk	Virtually Present
Comm. Officer	Evonne Zukiwski	Virtually Present
Fire Services Clerk	Meaghan Andreychuk	Virtually Present
Public	2 Members	Virtually Present
Media	No Members	N/A
Delegation, MCSNet	Rhonda Lafrance, CMO	Present in Chambers

Moment of Silence

Council and those present observed a minute of silence to honour Terry Cardinal "Papa Chief" of Saddle Lake, who passed away on March 29, 2024, at the age of 68 years.



2. Agenda:

482-24: Cere

That the Smoky Lake County Council Meeting Agenda for Thursday, March 7, 2024, be adopted, as amended:

Addition to the Agenda:

- Legal Issue: Proposed Supportive Living Facility Development, under the authority of the FOIP Act Section 16: Third Party Business Interests
- Personnel Issue, in respect to Chief Administrative Officer (CAO) Recruitment, under the authority of FOIP Act: Section 27: Privileged Information
- 3. Personnel Issue, in respect to Public Work Manager, under the authority of FOIP Act: Section 27: Privileged Information

Carried Unanimously.

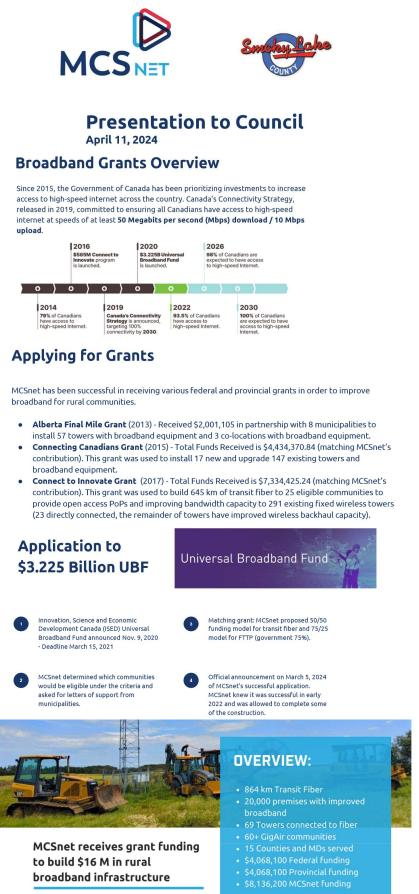
3. <u>Minutes:</u>

Nil.

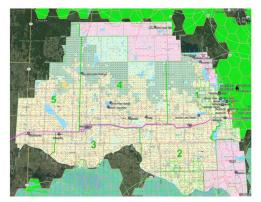
4. <u>Delegations:</u>

MCSNet - Rhonda Lafrance, Chief Marketing Officer

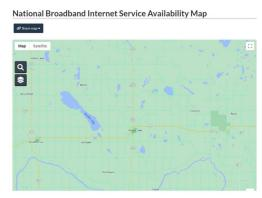
Present before Council from 9:03 a.m. to 9:23a.m. was Rhonda Lafrance, Chief Marketing Officer, MCSNet, to provide an update on where Smoky Lake County fits into MCSNet's future grant applications as follows:



Grant Projects in Smoky Lake County



Future Grant Applications



ISED Connect to Innovate -built transit fiber along Highway 28 which allowed us to launch GigAir in Waskatenau, Warspite, Smoky Lake, Vilna, Spedden Universal Broadband Fund -Spedden rural area and Southeast corner of County to receive enhanced broadband

According to the ISED National Broadband Internet Service Availability Map, most of the County is eligible for future broadband grants.

National Broadband Internet Service Availability Map

Alberta Broadband Fund

- Announced Fall of 2022
- \$36 million part of \$390-million commitment that it matched to ISED's UBF.
- Stream 1 applications were due on March 20, 2023. To be eligible for funding, • applicants were required to prove that mapped speeds are inaccurate. No announcements to date.
- Stream 2 intake has not been announced vet. The second intake. Community / ISP . Applications, will invite applications from communities and internet service providers for underserved households not included in applications for broadband funding programs like UBF, CRTC broadband fund and UBF Rapid Response Stream.

Alberta Broadband Fund Application

Once the Alberta Broadband Fund opens its Stream 2, we plan on applying for transit fiber to 4 existing towers and to two new towers to address the broadband coverage that Smoky Lake has brought forward in previous discussions including the NRED Grant application.

- Bellis
- Bellis Mons Lake area Metis Crossing area Smoky Lake North Waskatenau North Edwand area Vilna area



Thank You!



Anita Doktor (Sgt), Detachment Commander, Smoky Lake RCMP Detachment, entered Council Chambers, time 9:16 a.m.

One Member of the Public, virtually joined the meeting, time 9:18 a.m.

MCSNet Presentation

483-24: Halisky

That Smoky Lake County Council acknowledge the update received from the April 11, 2024, delegation: Rhonda Lafrance, Chief Marketing Officer, MCSNet, providing an overview of their broadband projects including the projects within the Smoky Lake Region:

- Innovation, Science and Economic Development Canada (ISED) Connect to Innovate: built transit fiber along Highway 28 which allowed us to launch GigAir in Waskatenau, Warspite, Smoky Lake, Vilna, Spedden; and
- Universal Broadband Fund (UBF): Spedden rural area and Southeast corner of County to receive enhanced broadband.

Carried.

Rhonda Lafrance, Chief Marketing Officer, MCSNet, left the meeting, time 9:23 a.m.

Smoky Lake RCMP Detachment

Present before Council from 9:23 a.m. to 9:38 a.m. was Anita Doktor (Sgt), Detachment Commander, Smoky Lake RCMP Detachment, to speak about the RCMP Performance Plan, and their community activities.

Chris Minailo, Public Works Manager, entered Council Chambers, time 9:28 a.m.

Chris Minailo, Public Works Manager, left Council Chambers, time 9:33 a.m.

Smoky Lake RCMP Detachment – Annual Performance Plan 2024-2025484-24: FenertyThat Smoky Lake County Council acknowledge A

That Smoky Lake County Council acknowledge Anita Doktor (Sgt), Detachment Commander, Smoky Lake RCMP Detachment, has consulted and discussed the detachment's progress against last years priority issues and furthermore, agree to collectively focus on the following Community Priority Issues:

1. Police / Community Relations - Police Visibility & Youth Eng, &

2. Crime Reduction - Property Crime,

as presented in the Royal Canadian Mounted Police Annual Performance Plan: "Acknowledgement of Consultation" Collator Code: K1652 for the fiscal year 2024-2025.

Carried.

5. <u>Public Hearing:</u>

Nil.

6. <u>Municipal Planning Commission:</u>

Nil.

7. <u>Request for Decision:</u>

7.5. 2023-24 ACP Grant Application – Municipal Land Use Suitability Tool (MLUST) RFP 485-24: Halisky That Smoky Lake County, as the Managing Partner, in partnership with the Town of Smoky Lake, the Village of Waskatenau and the Village of Vilna, for the Alberta Community Partnership (ACP) 2023-24 Grant, execute the Conditional Grant Agreement for Project No. 2324-IC-11, in the amount of \$99,900.00, and prepare a Request for Proposals for the preparation of a Regional Municipal Land Use Suitability Tool (MLUST), as per the conditions contained within the Conditional Grant Agreement.

Carried.

7.6. 2023 Safety Code Annual Review – Joint Accreditation No. J000148

486-24: Fenerty

That Smoky Lake County Council approve action taken by Administration in completing and submitting the Year-2023 Safety Codes Annual Internal Review for Joint Accreditation No. J000148, covering the period of January 1, 2023, to December 31, 2023.

Carried.

One Member of the Public, virtually left the meeting, time 9:58 a.m.

Carleigh Danyluk, Agricultural Fieldman, left the meeting virtually and entered Council Chambers, time 9:59 a.m.

7.7. Policy Statement No. 61-03-07: Application for Development Permit

487-24: Cere

That Smoky Lake County Council amend Policy Statement No. 61-03-07: Application for Development Permit, to reflect the adoption of the Planning and Development Fees Bylaw and the Intermunicipal Subdivision and Development Appeal Board Bylaw.

Tit	le: Ap	plicatior	for Developn	ent Permit	Policy No: 0	3-07			
Se	ction:	61		Section: P-A	Page No.:	1	of	13	E
Le	gislati	ve Refei	ence:	Alberta Provincial Statute Land Use Bylaw	5				
Pu	rpose		o outline the pro ike County.	ocedures and requirements	for applying for a De	evelo	pme	nt Per	mit in Smoky
Po	licy St	tatement	t and Guidelin	es:					
1	STA	TEMENT	0						
	1.1	Develo	oment Permits	are issued by Smoky Lake # Act R.S.A. 2000, Chapter I		the <i>l</i>	and	Use E	<i>lylaw</i> and the
	1.2			are issued by Smoky Lake uding new construction, and					
2.	DEFI	NITIONS	5						
	2.1	"Act" r	neans the Mun	icipal Government Act R.S.	A. 2000, Chapter M-	26, a	as ar	nendeo	d.
	2.2		oper" means ti g for a Develop	ne owner of lands on which ment Permit.	a Development is pr	opos	sed,	or any	other person
	2.3	"Devel	opment" mear	is development as defined i	n the Act, and includ	les ti	he fo	llowing	j :
		2.3.1	The carrying under land;	out of any construction or e	xcavation, or other o	pera	ation	s, in, o	n, over or
		2.3.2	premises, an	of a any change in the use of d, without restricting the gen nent of topsoil;					
		2.3.3	families occu	or on a parcel used for dwe pying and living in the build e for an increase in the num	ing or on the parcel,	and	any	alterat	ion or addition
		2.3.4	The placing of	of refuse or waste material of	n any land;				
		2.3.5	An excavatio	n or stockpile and the creati	on of either of them;				
		2.3.6		an addition to or replaceme y of them in, on, over or und		ding	and	the cor	nstruction or
		2.3.7	The resumpti	on of the use for which land	l or buildings had pre	eviou	isly l	been u	tilized;
		2.3.8	The use of la	nd for the storage or repair	of motor vehicles or	othe	r ma	chiner	v or equipmer

Title: App	olication	fo	r D	eve	lopr	ner	nt P	erm	nit					P	olic	y No	: 03	3-07							
Section:	61						See	ction	n: P	-A				P	age	No.:		2	of		13		Ε		
Policy St	atement	an	d C	Guid	delir	1es:	:																		
	2.3.9	d١	wel	ling	s, sk	cid s	sha	cks o	or ar	sive u ny oth ffixed	ner ty	ype o	f por	tabl	le b	uildin									table ot the
	2.3.10			plac an		ent	of a	ın alı	read	y con	istru	cted	ora	par	tially	/ con	stru	ucte	d bı	uilo	ding	on	ap	arc	el of
	2.3.11	T	he	ere	ction	of	sigr	ns, u	Inles	s oth	erwis	se e	emp	oted	by	the L	and	d Us	se B	yl	aw.				
2.4	" Devel Develo																					uni	cip	ality	s
2.5	"Develo Develo Officer,	pm	nen	t Au	thor	ity I	Byla	aw a	and a																s
2.6	" Devel develop This pe	pm	ent	an	d inc	lud	es,	whe	ere a	pplica	able,	plar	s, dı	awi	ings										
2.7	" Discr Develo										nd or	r buil	dings	s wit	thin	a sp	ecif	ic la	ind	us	e dis	trio	ct, f	or w	hich a
2.8	"Munic County appoint	, e	sta	blis	hed	in a	ICCO	ordar	nce	with th	he C	ount													
2.9	"Permi Develo conform	pm	nen	t Pe	ermit	sha	all b	be iss	sued																ich a
2.10	" Subd i Board e appoint	est	abli	ishe	ed by	the	e m	iunic	cipali	ty's S	Subdi	ivisio													
3. PRO	EDURE	S																							
3.1	Whene Develo Develo	pm	nen	t Pe																					

Title: App	lication for Developm	nent Permit	Policy No: 0	3-07			
Section:	61	Section: P-A	Page No.:	3	of	13	Ε
Policy Sta	tement and Guidelin	es:					
3.2	the Development Aut	nit Application Form (Schedule hority Officer, accompanied by th I-11: Planning and Developmen	e application fe				
3.3	Development Permit website at www.smol	application forms are available at sylakecounty.ab.ca.	the County off	ice ar	nd fro	om the	e County's
3.4		thority Officer must, within 20 da determine whether or not the ap				applic	ation for a
3.5		evelopment Permit shall be deer ty Officer, the application contain he application.					
3.6		red to in Subsection 3.4 may be e e Development Authority Officer.		agree	eme	nt in w	riting between
3.7		uthority Officer does not make a the time required under Subsecter.					
3.8	Subsection 3.4 or Sul	uthority Officer determines that a bsection 3.6, the Development A rming the Developer that said ap	uthority Officer	shall	issu	e to th	e Developer a
3.9	Subsection 3.4 or Sul	uthority Officer determines that a bsection 3.6, the Development A rming the Developer that said ap	uthority Officer	shall	issu	e to th	e Developer a
3.10	reason(s) why the ap documents and inform submitted by a date s	e Development Authority Officer i plication has been deemed incon nation as deemed necessary by et out in said notice or a later dat the Developer in order for said a	nplete and shal the Developme te agreed on be	l indic nt Aut	ate t thori n the	that ar ty Offi e Deve	ny outstanding cer shall be elopment
3.11	pursuant to Subsection	uthority Officer determines that th on 3.10 are complete, the Develo a writing, informing the Developer	pment Authority	y Offic	cer s	hall is	sue to the

I

Title: App	lication for Developn	nent Permit	Policy No: 03	3-07		
Section:	61	Section: P-A	Page No.:	4 of	13	E
Policy Sta	atement and Guidelin	es:				
3.12	Subsection 3.10 on o	to submit all the outstanding info r before the date referred to in th eemed refused by the Developm	e notice issued	under Sul	ursuar bsectio	nt to on 3.9, the
3.13		emed to be refused under Subse veloper a notice informing the De on(s) for said refusal.				
3.14	Subsection 3.8 or Su Authority Officer may	elopment Authority Officer has de bsection 3.11, in the course of re request additional information or ty Officer considers necessary to	viewing the app documentation	lication, th from the	ne Dev	elopment
3.15	Authority must issue	uthority refuses the application for to the Developer a notice informi d and the reason(s) for the refuse	ng the Develope			
3.16		thority must make a decision on he receipt by the Developer of a				
3.17		Subsection 3.16, the Developer sition 3.8 or 3.11 7 days from the				
3.18		red to in Subsection 3.16 may be er and the Development Authorit		agreeme	ent in v	vriting
3.19		uthority fails to make a decision r ection 3.16 or Subsection 3.18, th o be refused.				
3.20	the Land Use Bylaw,	is refused under Subsection 3.12 the Development Authority may for the same or a similar use, un	refuse a subseq	uent appl	ication	fora
3.21		veloper makes application for a E the Development Authority Office				
3.22		veloper makes application for a E By <i>law,</i> the Municipal Planning Co				

Title: App	lication for Deve	lopment Permit	Policy No: 0	3-07		100
Section:	61	Section: P-A	Page No.:	5 0	of 13	E
Policy Sta	atement and Guid	delines:				
4. APPE	ALS					
4.1	issues a Develop Section 645 of th	the Development Authority fail oment Permit to a Developer site Act, the Developer applying appeal to the Subdivision and	ubject to conditions, or for the Development F	r issue: Permit	s an orde or the pe	erunder
4.2	affected by an or	eveloper or other person affect der, decision or Development opeal to the Subdivision and De	Permit made or issued	d by the		
4.3	Development Pe	ion 4.1 and Subsection 4.2, no rmit for a Permitted Use unles r misinterpreted or if the applic ubsection 3.12.	s the provisions of the	Land	Use Byla	w were
4.4	the Development out in Smoky Lak	ed under Subsection 4.1 and 5 t Authority must file a notice of ke County Policy No. 61-11: <i>F</i> Development Appeal Board.	appeal, accompanied	by the	applicat	ion fee as set
4.5		al filed pursuant to Subsection peal Board within 21 days afte t Authority.				
4.6	within the 40-day 3.18, and the De	ent Authority has not made a d v period or within an extension veloper chooses to deem the a sion and Development Appeal S.	of that period agreed application refused, a	upon p notice	oursuant of appea	to Subsection I must be filed
4.7	notice of appeal	n order issued by the Develop must be filed with the Subdivis which the order is made.				
4.8		a notice of appeal, the Subdivis vithin 30 days after the receipt			al Board	must hold an
4.9		and Development Appeal Boa lecision within 15 days after co		on in w	riting tog	ether with
4.10	parties and perso	by the Subdivision and Develors subject only to an appeal t w, pursuant to the Act.				

Title: Application for Development Permit Policy No: 03-07 Section: P-A 6 of 13 Section: 61 Page No.: nt and Guidelines: Policy Statement an 5. ENFORCEMENT Where the Development Authority finds that a Development or use of land or a building is not in accordance with a Development Permit or the provisions of the *Land Use Bylaw*, as amended, the Development Authority may exercise the right to order compliance as outlined in the *Land Use Bylaw*, as amended, pursuant to the *Act*. 5.1 Section 61 SCHEDULE "A" 03-07 DEVELOPMENT PERMIT APPLICATION FORM DEVELOPMENT PERMIT INSTRUCTIONS It is important to read and understand the following instruction prior to completing this application for 1) Every application for a Development Permit shall be submitted in complete form, accompanied by the applicable application fee set pursuant to Smoky Lake County Policy No. 61-11: Planning and Develop application application fee set pursuant to sinkly take County Pointy Pointy No. 61-11. Planning and Development Fees. If site work or construction has commenced prior to obtaining a Development Permit, you are advised that <u>no further work on the Development is to occur until a Development Permit has been issued</u>. Any access to, site servicing of, or construction started on the property prior to the issuance of a Development Permit, and/or during the appeal period, is at the Developer's risk and may be subject to enforcement measures being taken pursuant to the *Land Use Bylaw* and/or the *Act*, where applicable. measures being taken pursuant to the Land Use Bylaw and/or the Act, where applicable. 2) An application for a Development Permit <u>shall</u> be accompanied by the following information: a site plan, to scale, showing the legal description; north arrow; location and dimension of property lines; existing utility rights-of-way and easements; fences; driveways; paved areas; proposed front, rear and side yard setbacks, if any; any provisions for off-street loading and vehicle parking; access and egress points to the site; and any encumbrance such as rights-of-way; e. existing and proposed building dimensions; c. the location of abandoned wells (if applicable), location of water bodies (if applicable), and the location of developed and undeveloped roads (if applicable); d. the type and location of water supply and sewage and waste water disposal facilities; e. a statement of ownership of the land and the interest of the applicant therein; g. the signatures of at least one of the registered landowners listed on the Certificate of Title; h. the estimated cost of the project or contract price; i. the estimated cost of the project or contract price; j. an application fee as established by Smoky Lake County Policy No. 61-11: *Planning and Development Fees*, as amended; Fees, as amended; written authorization from the registered owner authorizing the right-of-entry by the Development Authority to such lands or buildings as may be required for investigation of the proposed k. development: in the case of an application for a Development Permit on Crown Land, Provincial authorization for I. the Development; and m. any other information as required by the Development Authority. The Development Authority <u>may</u> also require additional information in order to assess the conformity of a proposed Development with the *Land Use Bylaw* before consideration of the Development Permit shall commence. Such information may include: a. floor plans;b. elevations and sections of any proposed buildings; Page 7 of 13. adule "A": Development Permit Application Form Section 61 03-07 a Real Property Report, or other documentation indicating the exact location of all structures on the property (prepared within the last five (5) years, in a form that is acceptable to the Development Authority; Authority; d. drainage, grading and landscaping plans which provide pre-and-post construction site elevations; e. a storm water management plan approved by Alberta Environment and Parks (or other appropriate provincial authority); f. a geotechnical report prepared, stamped and signed by a qualified professional registered in the Province of Alberta, in potentially hazardous or unstable areas; g. a biophysical assessment prepared, stamped and signed by a qualified professional registered in the Province of Alberta, on the impacts of the proposed Development on wildlife habitats and environments. environments; a reclamation plan for aggregate extraction or site grading and excavation h. an environmental assessment to determine potential contamination and mitigation; in the case of placement of an already constructed or partially constructed building on a parcel of j. land, information relating to the age and condition of the building and its compatibility with the District in which it is to be located; District in which it is to be located; a hydro-geological assessment, prepared, stamped and signed by a registered professional engineer or hydro-geologist, registered in the Province of Alberta, of any potential flooding or subsidence hazard that may, in the sole opinion of the Development Authority, affect the subject site; a site plan detailing how vegetation, topography disturbance or erosion is to be minimized; an environmental impact assessment describing a Development's potential environmental effects; within the Garner Lake Area Structure Plan area, a landscaping plan; a Cumulative Effects Assessment; the identification of all rights-of-way and easements within or abutting the subject property; and/or any additional information the Development Authority deems necessary. k. 1 Developers are advised to accurately locate any and all oil, gas, power, telephone and other utility lines on the subject site prior to the commencement of a Development by contacting Alberta One-Call at 1-800-242-4) 3447 or by visiting www.albertaonecall.com. 5) Please note, that a Development Permit <u>does not</u> constitute a Building Permit, or any other Permit issued pursuant to the *Safety Codes Act*. After obtaining a Development Permit from Smoky Lake County, a Developer is required to obtain the applicable *Safety Codes Act* Permits (Building, Plumbing, Gas, Electrical and Private Sewage Disposal) from the County's Safety Codes inspectors The Inspections Group Inc. Please contact The Inspections Group Inc. at 780-454-5048 or by email at <u>questions@inspectionsgroup.com</u>.

6) If you have any questions regarding this application package, please contact the Smoky Lake County Planning and Development Department at 780-656-3730 or by email at <u>pd@smokylakecounty.ab.ca</u>. Alternatively, you may arrange a pre-application meeting with Planning and Development staff to discuss a proposed Development.

Schedule "A": Development Permit Application Form

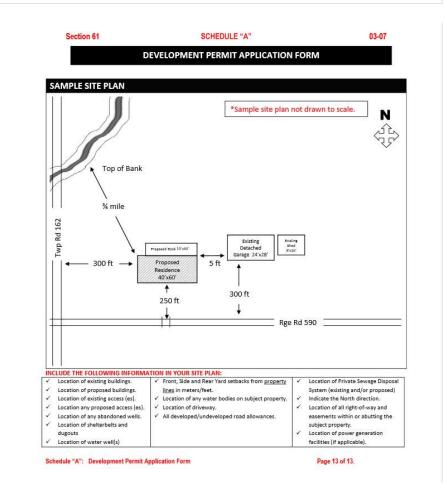
Page 8 of 13.

Section 61	SC	HEDULE "A"			03-07
	DEVELOPMENT PE	RMIT APPLIC	ATION FORM	I	
Internal Use Only					
Our File Number:	Your File Number:		Roll Number:		
Applicant Information					
Applicant/Agent:			Phone:		
Address:			Cell Phone	2:	
City/Prov.	Postal Code:		Fax:		
Email address:			Signature		
Applicant/Agent Authorization: 1 am			tered owner and that th		
and complete and is, to the best of m	y knowledge, a true statement of the	facts relating to this ap	plication.		
Registered Landowner Ir	formation			Owner	same as applica
Registered Owner:			Phone:		
Address:				25 - 25	
City/Prov.					
			signature.	-	
Section A - Property Info	rmation				Division
Legal: Lot Block	Plan	and Par	tof ¼Sec	Twp	
Subdivision Name (if applicabl					
Rural Address/Street Address		Parcel S	Size		
Number of existing dwellings	on property (please describe)				
Has any previous application b If yes, please describe the c	een filed in connection with t letails of the application and f		Yes 🗆 No		
Is the subject property near a	steen slope (avceeding 15%)?	□ Yes [
is the subject property near o					
Is the subject property within	800m of a provincial highway	7 D Yes	🗆 No		
Is the subject property near a	Confined Feeding Operation?	Yes	No Distance:		
is the subject property within	1.5km of a sour gas facility?	L Yes	No Distance:		
Is the subject property within Is the subject property immed			□ Yes □ No	Distance:	
If yes, the adjoining munici		boundary? L 1	es LI NO		
	ermit Application Form			Page 9 of 13.	

Is the property the subject of a licence, permit, approval, or othe	
Board, Energy Resources Conservation Board, Alberta Energy Re Commission?	gulator, Alberta Energy and Utilities Board or Alberta Utilities
If yes, please describe:	
Is the property the subject of a licence, permit, approval, or othe	er authorization granted by the Minister of Environment or
granted under any Act the Minister is responsible for under s.16	
If yes, please describe:	□ Yes □ No
Is the subject property immediately adjacent to the County bour	ndary? 🗆 Yes 🗆 No
If yes, the adjoining municipality is:	
*The Minister is responsible for the following Acts: AB Land Stew Surveys Act, Water Act. Please see attached list of resources for i	
Section B – Proposed Development Information	
Estimated Cost of Project \$	
Estimated Commencement Date	Estimated Completion Date
Dwelling: Floor Areasq. ft. % of	Lot Occupied Height of Dwellingft / m
Accessory Building Floor Area so ft % of	Lot Occupied Height of Acc. Bldg ft / m
Accessory building Thom Area	
Parking: No. of Off-Street Parking Stalls (if applicable)	
Land Use District (Zoning) of Property:	
Land ose bistnet (zoning) of hoperty.	
Description of Work:	
Section C – Preferred Method of Communication	
When a decision has been made on your file, do you wish for us	to:
□ call you for pick up □ mail the decision □ email the deci	ision
Section 608(1) of the Municipal Government Act, R.S.A. 2000, c.	M-26, as amended states:
608(1) Where this Act or a regulation or bylaw made under thi document may be sent by electronic means if	s Section requires a document to be sent to a person, the
accontent may be sent by electronic medils if	
	the sender by those electronic means and has provided an e-mail
address, website or other electronic address to the sen Schedule "A": Development Permit Application Form	der for that purpose. Page 10 of 13.
oursease is bereichment remit Application rom	rage to of 15.

I/we grant consent for the Development Authori regarding my/our application. YES	rity to communicate information and/or the decision electronically NO
OFFICE USE ONLY Type of Payment: DEBIT CASH CHEQUE Fee S	Authorization: Permitted Use Discretionary Use Issuing Officer's Name
Receipt #	Issuing Officer's Signature Date of Approval
Date Received	Comments and/or Variances

Our File Number:	Roll Number:	101010 10020
DEVELOPMENT PERMIT SITE PLAN		
		Ŷ
DATE:	SIGNATURE OF APPLICANT:	
DATE:	DEVELOPMENT AUTHORITY:	
dule "A": Development Permit Application Form	Pane	12 of 13.
date A . Development remit Application rom	rage	12 01 13.



488-24: Fenerty

7.8. Policy Statement No. 61-02: Resource Extraction Development Permit Application

That Smoky Lake County Policy Statement No. 61-02: Resource Extraction Development Permit Application, **be rescinded** as the said Policy is made redundant by Policy Statement No. 61-03: Application for Development Permit.

Carried.

Chris Minailo, Public Works Manager, entered Council Chambers, time 10:03 a.m.

Dave Franchuk, Environment & Parks Manager, left the meeting virtually and entered Council Chambers, time 10:05 a.m.

7.1. White Earth Creek Flood Mitigation

489-24: Cere

That Smoky Lake County Council acknowledge:

- 1. receipt of the research conducted by the Agricultural Department in respect to White Earth Creek flood mitigation; and acknowledge,
- 2. there is no single government responsible for the removal of debris in streams and the decision to remove debris from streams rests with the landowner, where they feel the debris is cause for concern; and if the landowner believes it is necessary to remove debris from streams, it is the landowners' responsibility to ensure they obtain any necessary authorization from Environment and Parks, in accordance with the correspondence received from the Assistant Deputy Minister of Alberta Environment and Parks, dated September 14, 2022; and acknowledge,
- 3. landowners can submit a request for services in accordance with Policy Statement No. 62-21-06: Beaver Control – Fee for Removal with Explosives, for the County to undertake beaver control services for a fee, which can mitigate flooding; and acknowledge,
- 4. the flooding from White Earth Creek onto the lands legally described as SE-32-59-16-W4 is currently not directly related to beavers; and acknowledge,
- 5. dredging and lowering the creek bed of White Earth Creek for flood mitigation on the lands legally described as SE-32-59-16-W4 is unreasonable as doing so would have significant negative environmental and wildlife impacts as well as significant financial burden onto the County,

and therefore, Smoky Lake County will not conduct any action to dredge and lower White Earth Creek's bed and will continue regular trapping of beavers and removal of dams where it is deemed to be necessary for flood mitigation and continue to seek awareness and consideration of any available grants in respect to flood mitigation.

Carried.

Carleigh Danyluk, Agricultural Fieldman, left Council Chambers and re-joined the meeting virtually, time 10:23 a.m.

7.2. Riverland Recreational Trail Society Annual Maintenance Fee

490-24: Halisky

Smoky Lake County Council extend an invitation to representatives from the Riverland Recreational Society and Smoky Lake Trail Twisters, to be a joint delegation to Council for the purpose of clarifying the Riverland Recreational Trail Society's Annual Maintenance fees.

7.3. Truckfill Water Storage Tanks for Extra Capacity

491-24: Fenerty That Smoky Lake County Council approve to add the cost in the amount of \$28,000.00 into the final Year-2024 budget for the purpose of funding the purchase of one 63 cubic meter stand up tank including mobilization, demobilization and required adaptive fittings and hoses, to be utilized for extra water storage capacity at the Smoky Lake County truck fill, as a proactive measure to assist the farming community during the predicted Year-2024 drought.

Carried.

Dave Franchuk, Environment & Parks Manager, left Council Chambers, time 10:44 a.m.

That Smoky Lake County Policy Statement No. 03-18-19: Five-Year

7.4. Lemonade Day: Teaching Kids the Power of Entrepreneurship

492-24: Halisky That Smoky Lake County support the Community Futures: St. Paul – Smoky Lake Region's project "Lemonade Day" on June 15, 2024, by promoting the event on social media; and participate in the Lemonade Day 2024 by: Issuing Lemonade Stand Business Licenses at a cost of \$1.00, and Entering into a simple lease – should the youth want to locate their stand on municipal land, in response to the correspondence from Penny Fox, General Manager, Community Futures, dated March 20, 2024; and Proclaim June 15, 2024 as LEMONADE DAY in Smoky Lake County.

Carried.

7.9. Policy Statement No. 03-18-19: Five-Year Road Plan

493-24: Halisky

Road Plan, be amended: Title: Five-Year Road Plan Policy No.: 18-19 Section: 03 Code: P-I Page No.: 1 of 9 F Legislation Reference: Municipal Government Act. The intent of the Five-Year Road plans is to identify and prioritize required Purpose: roadway improvements on a long-term basis Policy Statement and Guidelines: GUIDELINES 1. The Five-Year Road plan conforms with the objectives and criteria 1.1 outlined, as per Policy 03-15: Road Policy and Policy 03M-04: Road **Project Profile.** 1.2 The plan is limited to the identification of specific annual projects for a future period of Five-Years based on anticipated revenue and/or other budget and capacity limitation. 1.3 The Five-Year plan is subject to an annual review and update. 2. ROAD PLANS: REVIEW AND UPDATE PROCESS The Five-Year Road Plan will be reviewed, updated, and accepted by 2.1 Council as per Policy 08-11: Budget Development process during October and November of each year. The review process will include past year's projects. 2.2 23 The development and approval of a "new" Five-Year Plan will primarily include: uncompleted projects from the previous year, plus projects previously identified in plan. projects for coming year (previously identified in the plan). plus new proposed projects for third, fourth and fifth year. 2.4 The planned order of year-one construction projects will be determined every year with the setting of the Transportation Budget: Five-Year Road Plan, as per Policy 03-15: Road Policy. 2.5 Once the annual plan and construction schedule have been approved, additions or deletions of specific projects require approval by resolution of Council. Normally, changes to the above should be considered on the basis of persistent weather problems, major equipment problems or financial considerations only. Progress on the planned order of construction will be reported to Council by Public Works monthly.

	Information		
Calculat	ion of 2024 year: Project(s) Workd	ays:	
Proj	ect days: May to Mid-October 2024		
	5.5 months x 20 days = 110 days Less 20 days: weather and 20 days: moves/breakdowns, Equals 70 days	dust co	ntrols/road repairs
	Equals 70 days		
Mainten	ance Gravel:		
Mainten		ions	
	ance Gravel: 41,141.5 tonnes to be distributed among all divis	ions	
	41,141.5 tonnes to be distributed among all divis 5,000.0 tonnes of contingency gravel	ions =	\$ 68,585.00
Fhe 202	Ance Gravel: 41,141.5 tonnes to be distributed among all divis 5,000.0 tonnes of contingency gravel		\$ 68,585.00 \$ 816,415.00

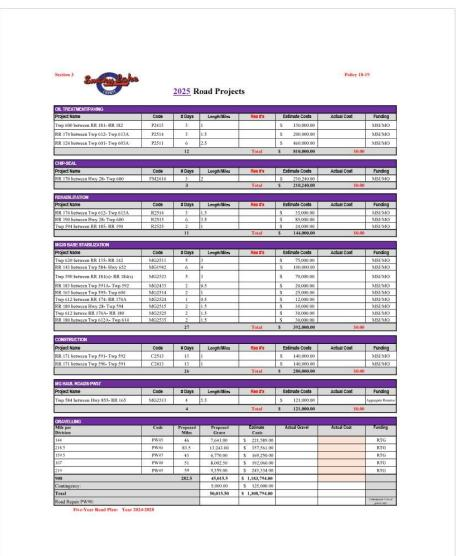
2024 Gravelling Projects Information

Road Categories		Description		Code	Rate of material/ Tonne - Ya	mile # of ards Year's
Exceptional	Extreme tra	affic and Heavy loads		Exc	187 - 15	50 annual
Category #1	Paved, oiled	d and base stabilized roads	5	C1		
Category # 2	High usage	arterial and feeder gravel	roads	C2	187 - 15	50 2
Category # 3		sage collector gravel roads ffic and serving several re		C3	156 - 12	25 3
Miles per Category	Code	Recommended Miles		mended avel	Estimate Costs	Actual Cost
	Code Exc		Gr			Actual Cost
Category	1075075	Miles	Gr	avel	Costs	Actual Cost
Category 19.0	Exc	Miles	Gr 2,1	avel	Costs	Actual Cost
Category 19.0 107.0	Exc Cl	Miles 11.5	Gr 2,1 14,-	avel 50.5	Costs \$ 59,092.00	Actual Cost
Category 19.0 107.0 153.5	Exc Cl C2	Miles 11.5 77.5	Gr 2,1 14,- 20,- 4,0	avel 50.5 192.0	Costs \$ 59,092.00 \$ 383,630.50	Actual Cost

Five-Year Road Plan: Year 2024-2028

^{im 3} Updated November 1, 2023 2023 Road Projects						Policy 18-18					
	# Days	LengthiMiles	Res #'s	114010-04	and the second second second		Actual Cost	Funding			
	2	0.5				\$	88,086.88	MSI/MO			
P2314		1						Aggregate Levy			
	4		Total	5	417,500.00	3	38,086.88				
Code	# Days	Length/Miles	Res #'s	Est	imate Costs		Actual Cost	Funding			
R2313	2	0.5		\$		\$	7,514.01	MSI/MO			
· ·	2	97.	Total	5	10,000.00	\$	7,514.01				
		_	_		_		_				
Code	# Days	Length/Miles	Res #'s	Eat	imate Costs		Actual Cost	Funding			
MG2322	7	5		s		\$	58,864.35	MSI/MO			
MG2323	1	0.5		\$	10,000.00	5	3,000.00	MSI/MO			
MG2333	4	2.5		\$			35,094.94	MSI/MO			
	1							MSI/MO			
								MSI/MO			
			+					MSI/MO MSI/MO			
	3		+	5	50,000.00	5		MSI/MO			
	2	1.25	-	\$		5		MSI/MO			
MG2311	6	4		\$	100,000,00		107,443.21	MSI/MO			
MG2345	2	1		\$	25,000.00	\$	26,532.47	MSI/MO			
MG2365	2	1.5		\$			26,788,17	MSI/MO			
		2				5		MSI/MO			
M02521		2.5	Total	s		8		MSI/MO			
			1000				4000000				
						_					
	# Days	Length/Miles		Est	imate Costa			Funding			
C2314				_		_					
	3		Total			5	57,384,02	1			
Code	# Days	Length/Miles	Res #'s	Est	imate Costs		Actual Cost	Funding			
MG2313	4	5.5		5	121,000.00	\$	72,460,46	Aggrugate Basarya			
	4	1	Total	5	121,000,00	5	72,460,46				
						-					
		AL	an ann a			_					
Code	Proposed Miles	Gravel	Costs	A	cozal Gravel		Actual Cost	Funding			
PW45	40	6,767.00	\$ 196,243.00		2,893,34	\$	\$8,850,74	RTG			
PW46	81.5	13,148.00		1	3,382.00	5	277,023.19	RTG			
PW47	.38	5,990.00	\$ 149,750.00			5	127,076.07	RTG			
PW48	45.5	7,144,50	\$ 171,468,00	1	6,118.26	\$	140,654,80	RTG			
PW49	66	10,420.00	\$ 270,920.00		8,943.23	s	200,157.24	RTG			
	271.0	43,469.5	\$ 1,143,377.00	1	6,442.76	5	833,762.04				
		5,000.00	\$ 125,000,00	_	7521.28	\$	156,214.88				
		3,000.00									
	R2313 Code MG2322 MG2322 MG2323 MG2323 MG2314 MG2335 MG2345 MG2311 Code L(2314) Code N(R2313) Code PW46 PW48 PW48	Code # Daye P2313 2 P2314 2 P2314 2 P2314 2 Code # Daye R02313 2 R02322 7 M02332 7 M02332 7 M02333 4 M02315 1 M02325 3 M02355 3 M02355 3 M02355 3 M02355 3 M02355 3 M02351 6 M02353 4 M02353 4 M02353 4 <	CODE B Days Lengthillie CODE 8 Days 1 P2314 2 1 2 1 3 P2314 2 1 CODE 8 Days Lengthillies P2314 2 1 CODE 8 Days Lengthillies R2231 2 0.5 CODE 8 Days Lengthillies MC2232 7 5 MC2233 4 2.5 MC2234 1 0.5 MC2235 2 1.5 MC2235 3 1.5 MC2235 2 1.5 MC2237 4 2.5 MC2231 4 2.5 MC	20223 Road Projects Code # Day Lengthillies Roll F P2314 2 1 7.021 P2314 2 1 7.021 P2314 2 1 7.021 Code # Urget Miles Roll F Code # Day Lengthiles Roll F Code # Day Lengthiles Roll F MC2212 7 5 MC2222 7 5 MC2233 4 25 MC2234 1 6.5 MC2235 2 1.5 MC2234 2 1.5 MC2235 3 1.5 MC2235 2 1.5 MC2235 2 1.5 MC2235 2 1.5 MC2234 2 1.5 MC2235 3 2.5	CODE FDays Lengthillies Roars Edit CODE # Days Lengthillies Roars Edit P2314 2 1 770-23 S P2314 2 1 770-23 S P2314 2 1 770-23 S Code # Days Lengthillies Roars S Code # Days Lengthillies Roars S Code # Days Lengthillies Roars S MC2232 7 8 S S S MC2233 4 25 S S S MC2234 1 6.5 S S S MC2235 2 1.5 S S S	Code F Day LengthNite Ro F 1 Estimate Code 12313 2 0.5 5 6.50000 12314 2 1 770-53 5 3.52,5000 12314 2 1 770-53 5 3.52,5000 12314 2 1 770-53 5 3.52,5000 12314 2 0.5 180 F 1 Estimate Code 10.50000 1201 2 0.5 180 F 1 Estimate Code 10.90000 12022 7 5 109.0000 10.90000 10.90000 M02221 7 5 109.0000 10.90000 10.90000 10.90000 M02231 4 5 5 109.0000 10.90000 10.90000 M02231 1 0.5 5 10.90000 10.90000 10.90000 M02231 1 0.5 5 3.90000 10.90000 10.90000 10.90000 10.90000 10.90000 10.900000 10.9000	CODE EDUX2 Code EDUX3 Code EDUX4 Res FX Entimal Code S 1 1 770-23 5 5.52.000 5 1 <t< td=""><td>CODE FDOP LegohNice Ros FS Estimate Code Actual Code 2213 2 1 770-23 5 5.50.00.0 5 8.000.8 2214 2 1 770-23 5 5.50.00.0 5 8.000.8 2 1 770-23 5 3.52.900.0 5 8.000.8 2 1 1 1 1 1 3 8.000.01 5 8.000.01 2 1</td></t<>	CODE FDOP LegohNice Ros FS Estimate Code Actual Code 2213 2 1 770-23 5 5.50.00.0 5 8.000.8 2214 2 1 770-23 5 5.50.00.0 5 8.000.8 2 1 770-23 5 3.52.900.0 5 8.000.8 2 1 1 1 1 1 3 8.000.01 5 8.000.01 2 1			

Section 3	2		Proposed oad Proje	ets		Policy 1	19-19
OIL TREATMENT/PAVING					Estimate Costs		
Project Name	Code	# Daya	Length/Miles	Ree #'s	The second se	Actual Cost	Fundin
Twp 590 between RR 174(N)- RR 180(s)	P1813	2	1.25	Total	\$ 150,000.00 \$ 150,000,00	\$0,0	MSL/M
CHIP-SEAL							
Project Name	Code	# Days	Length/Miles	Res #'s	Estimate Costs	Actual Cost	Fundin
		0		Total	5 -	50.0	10
				a totale	, ,	344	
MG30 BASE STABILIZATION	1		1	1	in the second second		1
Project Name	Code	# Daya	Length/Miles	Ree #'s	Estimate Costs	Actual Coet	Funding
RR 124 between Twp 601- Twp 603A	MG2411	5	2.5		\$ 62,500.00		MSI/MO
Twp 590 between RR 143(N)+ RR 144(S) RR 144 hetween Twp 590- Hwy 652	MG1822 MG2412	1	0.5	-	\$ 10,000.00		MSI/M
RR 144 between Hwy 595- Hwy 552 RR 164 between Hwy 28+ Twp 592A	MG2412 MG2423	8	1.5		\$ 80,000.00 \$ 70,000.00		MSI/MO MSI/MO
Twp 604 between RR 181- RR 184	MG2415	4	1.5	2	\$ 80,000,00		MSUM
Twp 504 Detween BR 181- RR 184	1 1002012	22	E.	Total	\$ 302,500.00	\$0,0	
CONSTRUCTION							
Project Name	Code	# Days	Length/Miles	Res #'s	Estimate Costs	Actual Cost	Fundin
		13		Total	s .	-50.0	10
NG HAUL ROADS-PWS7							
Project Name	Code	# Daya	Length/Miles	Res #'s	Estimate Costs	Actual Cost	Funding
Twp 584 between Hwy 855- RR 165	MG2413	-4	5.5		\$ 121,000.00		Aggregan Re
	10	4	ir.	Total	\$ 121,000.00	\$0.0	30
GRAVELLING							
Mile per Division	Code	Proposed Miles	Proposed Gravel	Estimate Costs	Actual Gravel	Actual Cost	Funding
144	PW45	38.5	6,517.50	\$ 189,007.50			RTG
218.5	PW46	79	12,851.00	\$ 346,977.00			RTG
159.5	PW47	36	5,817.50	\$ 145,437,50			RTG
167	PW48	41	6,659.50	\$ 159,828.00			RTG
219	PW-49	58	9,296:00	\$ 241,696.00	1 1		RTG
908	8	252.5	41,141.5	\$ 1,082,946.00			
Contingency			5,000.00	\$ 125,000.00			
Total			46,141.50	\$ 1,207,946,00			
				- the first and	2 K		Wangerick Cont.



Project Name Code REMAILITATION Code REMAILITATION Code Project Name Code RESAULTATION Project Name RESAULTATION Code Project Name Code RE 144 between Twp 590- Hay 46 MG2621 Party Statement Twp 590- FR 144 MG2622 RE 135 between Twp 595- Twp 660 MG2612 RE 135 between Twp 595- Twp 660 MG2612 RE 135 between Twp 595- Twp 660 MG2612 Project Name Code Tup 590 between RE 156(5+ RE 150A C2612 Tup 590 between RE 156(5+ RE 150A C2622 Tup 590 between RE 154(5) - RE 154A C2622 Tup 590 between RE 154(5+ RE 150A C26212 Tup 590 between RE 154(5- RE 154A C2622 Tup 592 between RE 174, RE 124A C2625 Tup 592 between RE 174, RE 124A C2625 Tup 592 between RE 174, RE 124A C2625	6 1 0.5	LengthNiles LengthNiles LengthNiles LengthNiles LengthNiles LengthNiles 0 5 0 5 0 5 1 1 0 5 1 0 5 1 0 5 1 1 0 5 1 1 1 1	Res To Total Res To Total Res To Total Res To	\$ 60,0 \$ 12,0 \$ 10,0 \$ 30,0 \$ 30,0 \$ 202,000 Estimate Co \$ 60,0 \$ 15,0 \$ 130,0 \$ 130,0 \$ 130,0		II Coet S0.00 II Coet S0.00 II Coet S0.00 II Coet II Coet	Funding MSEMC Funding MSEMC MSEMC MSEMC MSEMC MSEMC
Project Name Code Project Name Code Project Name Code R144 between Twp 590- Hwy 652 MG2012 Twp 592 between R1x 57- R1 R44 MG2022 Twp 592 between R1 R1x - R1 R42 MG2026 R1 R3 between Twp 592- Twp 500 MG2016 COMSTRUCTON Code Twp 592 between R1 S5(R) FR R50A Code Twp 590 between R8 15(N_6) FR 150A Code R200 between R8 15(N_6) FR 150A C2015 Twp 592 between R8 15(N_6) FR 155A C2015 Twp 592 between R8 12(N_6) FR 155A C2015 WG HALLE, R0A05- PW57 Project Name Code Code	* Days 0 * Days 8 6 1 1 0.5 2 2 7 * Days 7 4 4 12 12 6	LengthAtiles 6 4 0.5 1 LengthAtiles 0.5 0.5 0.5 1 1	Ree Te Total Ree Te Total Ree Te	Estimate Co S Estimate Co S S Estimate Co S S 202,000 S S 202,000 S S 202,000 S S S S S S S S S S S S S	eta Actua 	I Cost 50.00 I Cost 50.00	Funding MSEMO MSEMO MSEMO MSEMO MSEMO MSEMO Funding MSEMO
Project Name Code Project Name Code Project Name Code R144 between Twp 590- Hwy 652 MG2012 Twp 592 between R1x 57- R1 R44 MG2022 Twp 592 between R1 R1x - R1 R42 MG2026 R1 R3 between Twp 592- Twp 500 MG2016 COMSTRUCTON Code Twp 592 between R1 S5(R) FR R50A Code Twp 590 between R8 15(N_6) FR 150A Code R200 between R8 15(N_6) FR 150A C2015 Twp 592 between R8 15(N_6) FR 155A C2015 Twp 592 between R8 12(N_6) FR 155A C2015 WG HALLE, R0A05- PW57 Project Name Code Code	* Days 0 * Days 8 6 1 1 0.5 2 2 7 * Days 7 4 4 12 12 6	LengthAtiles 6 4 0.5 1 LengthAtiles 0.5 0.5 0.5 1 1	Ree Te Total Ree Te Total Ree Te	Estimate Co S Estimate Co S S Estimate Co S S 202,000 S S 202,000 S S 202,000 S S S S S S S S S S S S S	eta Actua 	I Cost 50.00 I Cost 50.00	Funding MSUMO MSUMO MSUMO MSUMO MSUMO Funding MSUMO
Project Name Code Project Name Code Project Name Code R144 between Twp 590- Hwy 652 MG2012 Twp 592 between R1x 57- R1 R44 MG2022 Twp 592 between R1 R1x - R1 R42 MG2026 R1 R3 between Twp 592- Twp 500 MG2016 COMSTRUCTON Code Twp 592 between R1 S5(R) FR R50A Code Twp 590 between R8 15(N_6) FR 150A Code R200 between R8 15(N_6) FR 150A C2015 Twp 592 between R8 15(N_6) FR 155A C2015 Twp 592 between R8 12(N_6) FR 155A C2015 WG HALLE, R0A05- PW57 Project Name Code Code	0 * Days 8 6 1 0.5 2 17.5 * Days 7 4 12 12 6	LengthAtiles 6 4 0.5 1 LengthAtiles 0.5 0.5 0.5 1 1	Total Res 20 Total Res 20	S Estimate Co \$ 90,0 \$ 60,0 \$ 12,0 \$ 10,0 \$ 10,0 \$ 10,0 \$ 202,000 Estimate Co \$ 60,0 \$ 15,0 \$ 15,0 \$ 130,0 \$ 130,0		50,00	Funding MSUMO MSUMO MSUMO MSUMO MSUMO Funding MSUMO
MG38 BASE STABLIZATION Code Project Name Code RR 144 between Trup 590- Hay 652 MG39314 Tup 584 between Trup 590- Hay 652 MG39314 Tup 584 between Trup 590- Fax 144 MG2022 RR 145 between Trup 590- Trup 591- MG2031 RR 158 between Trup 595- Trup 600 MG2042 CONSTRUCTION Project Name Code Tup 590 between RR 154(5+ RR 150A, C2612 C2612 Tup 590 between RR 154(5+ RR 150A, C2612 C2612 Tup 590 between RR 154(5+ RR 150A, C2612 C1115 Tup 590 between RR 171- RR 172, C1113 C115 Tup 590 between RR 174- RR 182, C115 C115 Tup 590 between RR 174- RR 192, C115 C115 R 200 between RR 174- RR 193, C1015 C1015 M 54MLE_R005-PM957 Project Name Code	0 * Days 8 6 1 0.5 2 17.5 * Days 7 4 12 12 6	LengthAtiles 6 4 0.5 1 LengthAtiles 0.5 0.5 0.5 1 1	Total Res 20 Total Res 20	S Estimate Co \$ 90,0 \$ 60,0 \$ 12,0 \$ 10,0 \$ 10,0 \$ 10,0 \$ 202,000 Estimate Co \$ 60,0 \$ 15,0 \$ 15,0 \$ 130,0 \$ 130,0		50,00	MSUMO Funding MSUMO MSUMO MSUMO Funding MSUMO
Project Name Code RR 144 between They 559- FLW 652 MG201; Tup 354 between Hey 559- RR 144 MG202; Tup 354 between Hey 559- RR 144 MG202; RE 135 between Wy 52-5 Tup 540 MG202; RR 135 between Wy 52-5 Tup 560 MG202; CONSTRUCTION Project Name Project Name Code Tup 590 between RR 156(5)- RR 150A C2512 Tup 590 between RR 156(5)- RR 151A C2622 Tup 590 between RR 156(5)- RR 151A C2612 Tup 590 between RR 156(5)- RR 151A C2612 Tup 590 between RR 156(5)- RR 151A C2615 Tup 592 between RR 1578, RT 156, RT 154(5)- C2615 MB 4MUE_ROADS-P0057 Project Name Code	# Daye 8 6 1 0.5 2 17.5 7 4 12 12 6	6 4 0.5 0.5 1 1 Lengthtilise 0.5 0.25 1 1	Ros 20 Total Ros 20	Estimate Co 5 90.0 5 60.0 5 12.0 5 10.0 5 30.0 5 202,000 Estimate Co 5 60.0 5 15.0 5 130.0 5 130.0 5 130.0	ats Actual 00.00 0.00 00.00 0.00 00.00 0.00 00.00 0.00 00.00 0.00 ats Actual 00.00 00.00	I Coaf 50,00	Funding MSUM0 MSUM0 MSUM0 MSUM0 Funding MSUM0
Project Name Code RR 144 between They 559- RR 144 MG201; Tup 354 between Hey 559- RR 144 MG202; Tup 354 between Hey 559- RR 144 MG202; R1 81 between Wy 520- Tup 510- MG203; RR 163 between Wy 520- Tup 510- MG204; RR 163 between Wy 520- Tup 500- MG204; CONSTRUCTION Project Name Code Tup 590 between RR 156(5)- RR 150A C2512; C2113; Tup 590 between RR 156(5)- RR 151A C262; C2115; Tup 592 between RR 154(5)- RR 154A C626; C115; Tup 592 between RR 154(5)- RR 154A C2615; C115; Tup 592 between RR 154(5)- RR 154A C2615; C115; MB 34MLF_ROADS-P0057 Project Name Code	# Daye 8 6 1 0.5 2 17.5 7 4 12 12 6	6 4 0.5 0.5 1 1 Lengthtilise 0.5 0.25 1 1	Ros 20 Total Ros 20	Estimate Co 5 90.0 5 60.0 5 12.0 5 10.0 5 30.0 5 202,000 Estimate Co 5 60.0 5 15.0 5 130.0 5 130.0 5 130.0	ats Actual 00.00 0.00 00.00 0.00 00.00 0.00 00.00 0.00 00.00 0.00 ats Actual 00.00 00.00	I Coaf 50,00	MSUMO MSUMO MSUMO MSUMO Funding MSUMO
Project Name Code RR 144 between They 559- RR 144 MG201; Tup 354 between Hey 559- RR 144 MG202; Tup 354 between Hey 559- RR 144 MG202; R1 81 between Wy 520- Tup 510- MG203; RR 163 between Wy 520- Tup 510- MG204; RR 163 between Wy 520- Tup 500- MG204; CONSTRUCTION Project Name Code Tup 590 between RR 156(5)- RR 150A C2512; C2113; Tup 590 between RR 156(5)- RR 151A C262; C2115; Tup 592 between RR 154(5)- RR 154A C626; C115; Tup 592 between RR 154(5)- RR 154A C2615; C115; Tup 592 between RR 154(5)- RR 154A C2615; C115; MB 34MLF_ROADS-P0057 Project Name Code	8 6 1 2 17.5 7 4 12 12 6	6 4 0.5 0.5 1 1 Lengthtilise 0.5 0.25 1 1	Total	\$ 90,0 \$ 60,0 \$ 12,0 \$ 10,0 \$ 30,0 \$ 30,0 \$ 202,000 Estimate Co \$ 60,0 \$ 15,0 \$ 130,0 \$ 10,0 \$ 1	00.00 00.00 00.00 00.00 00.00 00.00 00.00 00.00 00.00 00.00 00.00 00.00 00.00	50,00	MSL/MC MSL/MC MSL/MC MSL/MC Funding MSL/MC MSL/MC
RR 144 herveen Twp 590- Hwy 652 MG2012 Top 584 between Hwy 859- RR 144 MG2022 Top 592 between RR 18A- RR 182A MG2023 RR 163 between Twp 592- Twp 5910 MG2613 RR 163 between Twp 595- Twp 600 MG2614 CO0531110/0101 Co068 Project Name Co069 Tup 590 between RR 150(a5- RR 150A C2612 Tup 590 between RR 154(a)- RR 154A C213 R 200 between Vmp 592- Twp 592 C1715 Tup 592 between RR 154(a)- RR 155A C2615 W2 HALL ROADS-P0057 Project Name Co069	8 6 1 2 17.5 7 4 12 12 6	6 4 0.5 0.5 1 1 Lengthtilise 0.5 0.25 1 1	Total	\$ 90,0 \$ 60,0 \$ 12,0 \$ 10,0 \$ 30,0 \$ 30,0 \$ 202,000 Estimate Co \$ 60,0 \$ 15,0 \$ 130,0 \$ 10,0 \$ 1	00.00 00.00 00.00 00.00 00.00 00.00 00.00 00.00 00.00 00.00 00.00 00.00 00.00	50,00	MSL/MC MSL/MC MSL/MC MSL/MC Funding MSL/MC MSL/MC
Tup 384 between Hwy 859× RR 144 MCG202 Tup 392 between RR 181× RR 182A MCG202 RR 183 between Twp 592- Tup 591A MCG201 RR 183 between Twp 592- Tup 600 MCG201 CONSTRUCTION CONSTRUCTION Project Name Code Tup 390 between RR 1500. R2012 Tup 390 between RR 1500. R2012 Tup 392 between RR 1510. C2012 Tup 392 between RR 1510. C2012 Tup 392 between RR 1510. C2012 Tup 392 between RR 1510. C2013 RR 200 between Tup 592. C3015 MC MALLE, RADDS-P0057 Project Name Project Name Code	6 1 2 17.5 * Days 7 4 12 12 6	4 0.5 0.5 1 Length/Miles 0.5 0.25 1 1	Ros #e	\$ 60,0 \$ 12,0 \$ 10,0 \$ 30,0 \$ 202,000 Estimate Co \$ 60,0 \$ 15,0 \$ 130,0 \$ 130,0 \$ 130,0	00.00 00.00 00.00 00.00 0.00 0.00 0.00		MSUM0 MSUM0 MSUM0 MSUM0 Funding MSUM0
Twp 992 Derivecti RR 182. RR 182.A MC3022 RR 183 Derivecti VM 992.5. Twp 991.4 MC3025 RR 183 Derivecti VM 992.5. Twp 991.4 MC3025 RR 163 between Twp 995. Twp 600 MC2014 Project Name Code Tup 390 between RR 150(a5)- RR 150A C2012 Tup 390 between RR 154(a)- RR 154A C2012 Tup 392 between RR 154(a)- RR 154A C2113 R 200 between VM 9522- Tup 952 C2115 Tup 992 between RR 174A C2615 Tup 992 between RR 195A C2615 W2 MALL, R0A02-P0057 PPjeject Name Code	1 0.5 2 17.5 * Days 7 4 12 12 6	0.5 0.5 1 Length/titles 0.5 0.25 1 1	Ros #e	\$ 12,0 \$ 10,0 \$ 30,0 \$ 30,0 \$ 202,000 Estimate Co \$ 60,0 \$ 15,0 \$ 130,0 \$ 130,0	00.00 00.00 0.00 0.00 0.00 00.00 00.00		MSUM MSUM MSUM Funding MSUM MSUM
RR 183 hetween Twp 592- Twp 501/^ MG2633 RR 163 hetween Twp 595- Twp 600 MG2616 COK83784/JCT/D00 MG2616 Typ 590 between RR 1500.p. RR 150.A Code Typ 590 between RR 1500.p. RR 150.A C2612 Typ 590 between RR 1500.p. RR 150.A C2612 Typ 590 between RR 1540.p. RR 147.A C2612 Typ 590 between RR 171- RR 172 C2113 RR 200 between RR 170.p. RR 195.A C2615 MG HALLE, ROADS-P0057 Project Name Code Code	0.5 2 17.5 * Days 7 4 12 12 6	1 Lengthililies 0.5 0.25 1 1	Ros #e	\$ 10,0 \$ 30,0 \$ 202,000 Estimate Co \$ 60,0 \$ 15,0 \$ 130,0 \$ 130,0	00.00 00.00 0.00 0.00 00.00 00.00		MSL/MC Funding MSL/MC MSL/MC
COMBITMUCTION Code Project Name Code Top 590 between RR 1500- RR 150.4 C2612 Top 590 between RR 1540- RR 154.4 C2622 Top 592 between RR 1540- RR 157. C2113 RR 200 between RR 174- RR 172 C2101 Top 592 between RR 1920- RR 195.4 C2622 MG HALLE, ROADS-PMS7 Project Name Code	17.5 * Days 7 4 12 12 6	Length/Miles 0.5 0.25 1	Ros #e	S 202,000 Eatimate Co S 60,0 S 15,0 S 130,0 S 130,0	9.90 sts Actua 00.00 00.00		Funding MSI/MO MSI/MO
Project Name Code Top 590 between RR 150(s)- RR 150A C2612 Top 590 between RR 154(s)- RR 154A C2622 Top 592 between RR 171- RR 172 C2113 RR 200 between TR 952- Top 593 C7175 Top 592 between RR 200- RR 195A C2615 WG HALL, RDADS-PW07 Project Name	# Days 7 4 12 12 6	0.5 0.25 1 1	Ros #e	Estimate Co \$ 60,0 \$ 15,0 \$ 130,0 \$ 130,0	ata Actua 00.00 00.00		MSI/MO MSI/MO
Project Name Code Top 590 between RR 150(s)- RR 150A C2612 Top 590 between RR 154(s)- RR 154A C2622 Top 592 between RR 171- RR 172 C2113 RR 200 between TR 952- Top 593 C7175 Top 592 between RR 200- RR 195A C2615 WG HALL, RDADS-PW07 Project Name	7 4 12 12 6	0.5 0.25 1 1		\$ 60,0 \$ 15,0 \$ 130,0 \$ 130,0	00.00 00.00	il Cost	MSI/MO MSI/MO
Top 390 between RR 150ab RR 190A C2612 Top 590 between RR 154b; PR 154A C2622 Top 590 between RR 154b; PR 154A C2622 Top 592 between RR 171- RR 172 C2113 RR 200 between RR 174- RR 172 C213 Top 592 between RR 174- RR 172 C213 Top 592 between RR 174- RR 172 C213 MG MAUL MOADS P0057 Project Name Code	7 4 12 12 6	0.5 0.25 1 1		\$ 60,0 \$ 15,0 \$ 130,0 \$ 130,0	00.00 00.00	I Cost	MSI/MO MSI/MO
Twp 599 between RR 154,0 - RR 154,A C2622 Twp 592 between RR 171- RR 172 C2113 RR 200 between Twp 592- Twp 593 C1715 Twp 592 between RR 200- RR 195,A C2615 WG HAUL ROADS-PW57 Project Name Code Code	4 12 12 6	0.25 1 1		\$ 15,0 \$ 130,0 \$ 130,0	00.00		MSUMO
Twp 592 between RR 171- RR 172 C2113 RR 200 between Twp 592- Twp 593 C1715 Twp 592 between RR 200- RR 195A C2015 WG HAUL ROADS-PW57 Project Name Code Code	12 12 6	1		\$ 130,0 \$ 130,0			
RR 200 between Twp 592-Twp 593 C1715 Twp 592 between RR 200- RR 195A C2615 MG HAUL ROADS-PW57 Project Name Code	12	1		5 130,0	00,00		
Twp 592 between RR 200- RR 195A C2615 MG HAUL RDAG8-PW57 Project Name Code	6	1					MSI/MO
MG HAUL ROADS-PW57 Project Name Code		10.5		\$ 50,0	00.00		MSI/MO MSI/MO
Project Name Code			Total	5 385,00		\$0.00	NEST IN
Project Name Code							
and the second	# Days	LengthMiles	Res #'s	Estimate Co	oto Actua	I Cost	Funding
Twp 384 between twy 8554 KK 105 Mil2012		5.5	1100 - 0		00.00		Aggregate Res
	4	10.00	Total	5 121,000		\$0.00	-qgraph in-
			Total	5 141,000	1,00	30,00	
GRAVELLING	10.0			N. 22 W.C.	a a aa	53 - 7	a 16-15-
Mile per Code Division	Proposed Miles	Proposed Grave	Estimate Costa	Actual Grav	el Actua	il Cost	Funding
144 PW45	40.5	6,798.50	\$ 197,156.5	50			RTG
218.5 PW46	83.5	13,615.00	\$ 367,605.0	bi			RTG
159.5 PW47	41.5	6,675.50	\$ 166,887.5	50			RTG
167 PW48	52.5	8,360.50	\$ 200,652.0	00			RTG
219 PW49	70	11,168.00	\$ 290,368.0	90			RTG
908	288.0	46,617.5	\$1,222,669.00				
Contingency		5,000.00	\$ 125,000.0		_		_
Total		51,617.50	\$1,347,669.00	8	_		Internet Con
Road Repair PW90:							Dahalpenda Can anatol anti-
Five-Year Road Plan: Year 2024-2028							Bancon mail

Section 3						Policy 1	4.19
Sand by Lake						Policy Is	-13
Contraction		2027 R	oad Proje	cts			
OIL TREATMENT/PAVING							
Project Name	Code	# Days	Length/Miles	Res 2's	Estimate Costs	Actual Cost	Funding
							MSI/MO
		0	97L	Tetal	s -	59,0	ř.
REHABILITATION							-
Project Name	Code	# Daya	Length/Miles	Res #'s	Estimate Costs	Actual Cost	Funding
							MSI/MO
	N.:	0	5 A.	Total	5 -	5 -	10
MG30 BASE STABILIZATION							
Project Name	Code	# Daya	Length/Miles	Res #'s	Estimate Costs	Actual Cost	Funding
RR 144 between Twp 590- Hwy 652	MG2712	8	6		\$ 100,000.00		MSI/MO
Twp 592 bewteen RR 171- RR 172	MG2723	2	li	-	\$ 20,000.00		MSEMO
RR 164 between Hwy 28- Twp 584A	MG2733	8	5.5	0	\$ 125,000.00	0	MSI/MO
Twp 612 between RR 174- RR 174A	MG2714	1	0.5		\$ 15,000.00		MSE/MO
Twp 612 between RR 174A+ RR 180	MG2715	2	1.5		\$ 37,000.00	3	MSI/MO
RR 180 between Twp 612A- Twp 614	MG2725	3	1.5		\$ 37,000.00		MSI/MO
Twp 604 between RR 181- RR 183	MG2735	4	2		\$ 65,000.00		MSI/MO
	407	28	<u> </u>	Total	\$ 399,000.00	50.0));
CONSTRUCTION							
Project Name	Code	# Days	Length/Miles	Res #'s	Estimate Costa	Actual Cost	Funding
RR 162 between Twp 594- Twp 594A	C2714	3	0.25		\$ 50,000.00		MSI/MO
		3		Total	\$ 50,000.00	5 -	
MG HAUL ROADS-PW57							
Project Name	Code	# Days	Length/Miles	Res #'s	Estimate Costs	Actual Cost	Funding
Twp 584 between Hwy 855- RR 165	MG2713	4	5.5	1	\$ 121,000.00		Aggregate Reserve
		4		Total	\$ 121,000.00	5 -	
GRAVELLING Mile per	Code	Proposed	Proposed	Estimate	Actual Gravel	Actual Cost	Funding
Division	Cour	Miles	Grave	Costs	HAUSE GRAVES	Matural Cost	, anong
144	PW45	39	6,611.00	\$ 191,719.00			RTG
218.5	PW46	75	12,134.00	\$ 327,618.00			RTG
159.5	PW47	32.5	5,132.00	\$ 128,300.00		E I	RTG
167	PW48	37	5,818.50	\$ 139,644.00			RTG
219	PW49	54	8,548.00	\$ 222,248.00			RTG
0.00		237.5	38,243.5	\$1,009,529,00			
908							
			5,000.00	\$ 125,000.00			
908 Contingency: Total			5,000.00 43,243.50	\$ 125,000.00 \$1,134,529.00			

Section 3 Surface laboration		<u>2028</u> R	oad Proje	ets		Policy	
OIL TREATMENT/PAVING							
Project Name	Code	# Days	LengthiMiles	Res #'9	Estimate Costs	Actual Cost	Fundin
	1		1			-	MSI/M
		0		Total	s -	\$0.	00
REHABILITATION				and the second se			
Project Name	Code	# Days	Length/Miles	R#8#'2	Estimate Costs	Actual Cost	Fundin
						100000	MSUM
		0		Total	s -	5	1
	_						_
NG30 BASE STABILIZATION		-		-			
Project Name	Code	# Days	Length/Miles	Res #'5	Eatimate Costs	Actual Cost	Fundin
Twp 620 between RR 135- RR 142	MG2811	5	3		\$ 80,000.00		MSI/M
RR 144 between Twp 590- Hwy 652	MG2812	8	6		\$ 100,000.00 \$ 40,000.00	-	MSUM
Twp 604 between RR 191- RR 192A Twp 604 between RR 181- RR 184	MG2815 MG2825	3	1.5		\$ \$5,000.00		MSL/M MSL/M
Twp 604 between RR 181- RR 184	3402825	21	12	Total	\$ 305,000,00	S0.	
				T OTAL	0 00000000	00	
CONSTRUCTION			NUMBER OF THE				a transmission
Project Name	Code	# Daya	LengthiMiles	Ree #'s	Estimate Costs	Actual Coat	Fundin
	-	0		Total	s -	5 -	MSUM
					- 72		-
MG HAUL ROADS-PW57							
Project Name	Code	# Daya	LengthiMiles	Rea #'a	Estimate Costa	Actual Cost	Fundin
Twp 584 between Hwy 855- RR 165	MG2813	4	5.5	6	\$ 130,000.00	6	Aggregate Re
		4		Total	S 130,000.00	5 -	
and the second							
GRAVELLING	Code	Proposed	Proposed	Estimate	Actual Grave	Actual Cost	Funding
Division	Code	Miles	Gravel	Costs	Actual Gravel	Actual Cost	runding
144	PW45	43.5	7,297,50	\$ 211,627,50			RTG
218.5	PW46	80.5	13,085.00	\$ 353,295.00		8	RTG
159.5	PW47	46.5	7,455.50	\$ 186,387.50			RTG
167	PW48	55	8,843.50	\$ 212,244.00			RTG
219	PW49	64	10,232.00	\$ 266,032.00			RTG
988	10 ×	289.5	46,913.5	\$ 1,229,586.00			
Contingency:			5,000.00	\$ 125,000.00		0	18
Total			51,913.50	\$ 1,354,586.00			

Carried.

7.10. Backsloping Application

494-24: Halisky

That Smoky Lake County Council approve the backsloping program project along the lands legally described as SE-35-59-16-W4, adjacent to Range Road 161, as per the application received from Dan and Ashley Gargus, dated April 3, 2024, and subject to the pass of an inspection conducted by the Public Works Manager or designate, upon completion the County will provide funding to the applicant in the amount of half the total cost of the project up to a maximum amount of \$2,500.00, in accordance with County Policy Statement No. 03-21-06.

Carried.

One Member of the Public, virtually joined the meeting, time 10:56 a.m.

7.11. Highway 28 Speed Reduction Along Town of Smoky Lake

495-24: Cere That Smoky Lake County request an update in respect to the status of the ministerial order to lower the speed limit of Highway 28 along the Town of Smoky Lake, as per the March 27, 2023 letter addressed to the Reeve of Smoky Lake County and Mayor of the Town of Smoky Lake, from the Honourable Deven Dreeshen, Minister of Transportation and Economic Corridors, stating: "I agree that a posted speed limit of 80 kilometres per hour could be accommodated for this section of roadway. I have asked department staff to prepare the ministerial order so that the lower speed limit can be implemented. The speed limit would then come into effect once the ministerial order is complete and the signs are installed.".

Carried.

7.12. Bylaw No.1460-24: Annual Borrowing Bylaw

496-24: Cere

That Smoky Lake County Bylaw No. 1460-24: Borrowing Bylaw, for the purpose of providing authorization to borrow up to \$5,000,000.00 on the operating line of credit and \$50,000.00 on the Corporate Mastercard Account, be given **FIRST READING**.

Carried.

497-24: Serben

498-24: Fenerty

Moved by Councillor Fenerty that Smoky Lake County Bylaw No. 1460-24: Borrowing Bylaw, for the purpose of providing authorization to borrow up to \$5,000,000.00 on the operating line of credit and \$50,000.00 on the Corporate Mastercard Account, be given **SECOND READING**.

Carried.

Moved By Councillor Gawalko that Smoky Lake County Council give **unanimous consent for permission for Third Reading** to Bylaw No. 1460-24: Borrowing Bylaw, for the purpose of providing authorization to borrow up to \$5,000,000.00 on the operating line of credit and \$50,000.00 on the Corporate Mastercard Account.

Carried Unanimously.

Moved by Councillor Halisky that Smoky Lake County Bylaw No. 1460-24: Borrowing Bylaw, for the purpose of providing authorization to borrow up to \$5,000,000.00 on the operating line of credit and \$50,000.00 on the Corporate Mastercard Account, be given **THIRD & FINAL READING**, and that the Reeve and the Chief Administrative Officer are hereby authorized to fix their signatures to all necessary documents and that the corporate seal also be fastened where it is deemed to be necessary.

Carried.

7.13. Vilna/Bellis Citizens on Patrol's Request for Donation

That Smoky Lake County Council acknowledge the release of County funds to the Vilna/Bellis Citizens on Patrol, in the amount of \$3,000.00 as per Council's September 26, 2018, annual funding Motion #940-18, and in respect to the letter deferred on March 16, 2023, from Vilna/Bellis Citizens on Patrol's letter received, dated February 24, 2023, requesting funding.

Carried.

8. Interim Chief Administrative Officer's Report:

Nil.

9. <u>Council Committee Reports:</u>

Nil.

10. <u>Correspondence:</u>

10.1. Minister Approval of North Saskatchewan River as a Canadian Heritage River

That Smoky Lake County Council acknowledge receipt of the letter from Minister of Environment & Climate Change, dated February 2, 2024, approving the designation of Alberta section of the North Saskatchewan River as a Canadian Heritage River.

Carried.

10.2. Alberta Designates North Saskatchewan River as a Canadian Heritage River

499-24: CereThat Smoky Lake County Council acknowledge receipt of the News
Release from Government of Canada, dated March 22, 2024, titled:
"Governments of Canada and Alberta officially designate Alberta
section of the North Saskatchewan River as a Canadian Heritage River".

Carried.

10.3. Award Nomination of the North Saskatchewan River Heritage River Designation 500-24: Halisky That Smoky Lake County Council approve action taken as per the email received from Chris Hardwicke, Principal, Urban Design, O2 Planning + Design Inc., dated March 13, 2024, providing notice of their submission to the Alberta Professional Planners Institute (APPI) 2024 Planning Awards, for the 'North Saskatchewan River (kisiskâciwani-sîpiy) in Alberta Heritage River Designation Document: a 'living strategy' Concept Plan' under the 'Special Study' Category Three.

Carried.

10.4. Métis Nation of Alberta: "Notice of Engagement - Healing Waters Tea and Talk" 501-24: Cere That Smoky Lake County Council who can attend – attend, the event as

per the from Métis Nation of Alberta (MAN) poster titled: "Notice of Engagement - Healing Waters Tea and Talk" scheduled for Thursday, April 18, 2024, 6:00 p.m. to 9:00 p.m. at the Ukrainian National Hall, Smoky Lake, and approve action taken by Administration in promoting the MNA's event on social media to increase County resident's awareness of the event.

Carried.

10.5. Two-Year Extension to Provincial Education Requisition Credit (PERC) Program

502-24: Gawalko That Smoky Lake County Council acknowledge receipt of the letter from Minister of Municipal Affairs, received March 22, 2024, announcing a two-year extension to the Provincial Education Requisition Credit (PERC) Program and promising to continue working in collaboration with partners in industry, Rural Municipalities of Alberta, Alberta Municipalities, and the Alberta Energy Regulator, to ensure oil and gas companies pay their fair share of taxes.

Carried.

10.6. Explore Edmonton Forgoes the Farm Family Awards Program in Year-2024

503-24: Halisky That Smoky Lake County Council write a letter of disappointment in response to the email from Kimberly Zagar, Agricultural Specialist, Community Initiatives and Agriculture, Explore Edmonton, dated March 15, 2024, announcing their decision to forgo the Farm Family Awards program in Year-2024; and forward the information to the Agricultural Service Board.

Carried.

504-24: Gawalko That Smoky Lake County Council acknowledge the email from Kimberly Zagar, Agricultural Specialist, Community Initiatives and Agriculture, Explore Edmonton, dated March 15, 2024, announcing their decision to forgo the Farm Family Awards program in Year-2024.

Carried.

10.7. News Release - Alberta Government - Investment for More Rual Physicians 505-24: Serben That Smoky Lake County Council acknowledge receipt of the New Release from Alberta Government, dated April 3, 2024, announcing a \$224.8 million investment through Budget 2024 to help train more physicians in rural areas by "working with post-secondary institutions to train more physician in rural area because students who learn in rural communities are more likely to stay and work in them after completing training"; and distribute to the information local schools for awareness.

10.8. News Release - Smoky Lake Public Library - Employment and Citizenship Support 506-24: Halisky That Smoky Lake County Council acknowledge receipt of the New Release from Smoky Lake Public Library, received April 4, 2024, announcing "Employment and Citizenship Support", including resume writing, job searches, PR card renewal, and finding/sending government forms; and share the news release on the County's Social Media.

Carried.

10.9. Minister's Award for Municipal Excellence for the joint Métis Solar Project

507-24: Cere

508-24: Fenerty

That Smoky Lake County, as a grant funding application partner of the completed joint Métis Solar Project, support and acknowledge the Town of Smoky Lake has completed a submission to the Minister's Award for Municipal Excellence for the said Métis Solar Project, as per the email received from Dawn Phillips, Chief Administrative Officer, Town of Smoky Lake, dated March 29, 2024.

Carried.

10.10. Email from Deputy Reeve Fenerty - Bridge BF08200 "Contingency plan / grant"

That Smoky Lake County Council acknowledge receipt of the email from Deputy Reeve Fenerty, dated April 3, 2024, requesting "Bridge 8200 – Contingency plan / grant" be placed on the April 11, 2024, Council Meeting Agenda; and request an update in respect to same through the Public Works Manager, from Jen Plamondon, P.Eng., Project Manager, of Associated Engineering Alberta Ltd..

Carried.

11. Information Releases:

Nil.

12. <u>Financial Reports:</u>

Bills and Accounts – Cheque Register

509-24: Halisky

That Smoky Lake County's Cheque Register as of March 7, 2024, as follows, be filed for information:

County Council Meeting: Apr. 11th 2024						
Batch #	Cheque Numbers	Total of Batch				
PMCHQ217	54146 TO 54167	\$77,435.55				
PMCHQ219	54169 TO 54189	\$55,262.39				
PMCHQ221	54190 TO 54200	\$36,290.39				
PMCHQ222	54201 TO 54216	\$122,961.61				
PMCHQ225	54217 TO 54219	\$198,411.25				
PMCHQ226	54220 TO 54236	\$74,317.96				
PMCHQ228	54237	\$11,844.62				
Total Cheques from 54146 T	\$576,523.77					

Batch #	EFT Numbers	Total of Batch
240330	1284 TO 1293	\$79,967.86
240313	1294 TO 1302	\$225,932.38
240320	1303 TO 1306	\$77,801.55
240325	1307 TO 1314	\$23,156.23
240328	1315 TO 1316	\$15,944.64
240430	1317 TO 1326	\$74,699.15
Total EFTs from 1	284 TO 1326	\$497,501.81

Direct Debit Register

Batch #	Description	Total of Batch
PMPAY073	My HAS	\$1,770.43
PMPAY074	My HAS	\$434.87
PMTRX680	ENTERPRISE FLEET MNGT	\$259,656.25
PMTRX681	ENTERPRISE FLEET MNGT	\$1,063.13
Total Direct Debits		\$262,924.68
Grand Total Bills an	\$1,336,950.26	

(Note: From General Account)

Carried.

13. Next Meeting(s): **Next & Scheduled County Council Meetings** That the next Smoky Lake County Council Meetings be re-confirmed 510-24: Fenerty and scheduled as follows: Wednesday, April 24, 2024, 9:00 a.m. (Budget), Thursday, April 25, 2024, at 9:00 a.m., (Regular), Thursday, May 9, 2024, at 9:00 a.m., (Regular), Thursday, May 23, 2024, at 9:00 a.m. (Regular), to be held virtually, through Electronic Communication Technology as per Bylaw 1376-20 and/or physically in County Council Chambers. Carried. 11:33 a.m. to 11:34 **Public Question and Answer Period:** a.m. None. Addition to the Agenda - Executive Session: Personnel Issues - Public Works Manager and Chief Administrative Officer Recruitment 511-24: Serben That Smoky Lake County Council go into Executive Session to discuss the following issues, in the presence of all Council, Interim Chief Administrative Officer, Finance Manager, Planning & Development Manager, Executive Services Clerk, and Public Works Manager under FOIP Section 27: Privileged Information, from 11:34 a.m. to 12:01 p.m., a Personnel Issue, in respect to Public Works Manager, and (the Finance Manager, Planning & Development Manager, Executive Services Clerk, and Public Works Manager, left Executive Session, time 12:01 p.m.) from 12:02 p.m. to 12:18 p.m., a Personnel Issue, in respect to Chief Administrative Officer (CAO) Recruitment. Carried. 512-24: Serben That Smoky Lake County Council go out of Executive Session, time 12:18 p.m. Carried. **Meeting Recessed** Meeting recessed for Lunch, time 12:19 p.m. The meeting reconvened on a call to order by the Reeve at 12:54 p.m. in Meeting Reconvened the physical (or virtual) presence of all Council Members, Interim Chief Administrative Officer, Finance Manager, Planning and Development Manager, Executive Services Clerk, Communications Officer, Public Works Manager, and one Members of the Public. Addition to the Agenda - Executive Session: Legal Issue - Proposed Supportive Living Facility Development 513-24: Cere That Smoky Lake County Council go into Executive Session to discuss a Legal Issue: Proposed Supportive Living Facility Development, under the authority of the FOIP Act Section 16: Third Party Business Interests, in the presence of all Council, Interim Chief Administrative Officer, Finance Manager, Planning & Development Manager, Executive Services Clerk, Public Works Manager, and via telephone: Metis Nation of Alberta's representative: Aaron Barner, Senior Executive Officer, time 12:55 p.m.

15. **ADJOURNMENT:**

515-24: Gawalko	That the Smoky	Lake Coun	y Council	Meeting of	of April	11,	2024,	be
	adjourned, time 1	l:20 p.m						

Carried.

REEVE

SEAL

CHIEF ADMINISTRATIVE OFFICER